TO THE ACQUISITION OF REAL PROPERTY BY THE WEST VILLAGES IMPROVEMENT DISTRICT

The City of North Port, a Florida municipal corporation, acknowledges and consents to the following:

- 1. The West Villages Improvement District ("WVID") is an independent special district of the State of Florida, organized and operating in accordance with the provisions of Chapter 2004-456, Laws of Florida, as amended and supplemented (together the "Act").
- 2. WVID's jurisdiction encompasses real property, a substantial portion of which is located within the jurisdictional boundaries of the City of North Port, Florida (the "City"). The Act provides that WVID shall not obtain fee simple title to any real property located within the City without first obtaining the approval of the City Commission for such acquisition.
- 3. The WVID has informed the City that it plans to purchase real property within the City, bearing Sarasota County Property Appraiser Parcel Identification Numbers 0778010316, 0778010318, and 0778010320, and further described in the legal description attached as Exhibit "A" (the "Property"). The Property contains certain portions of Tract 312, Gran Paradiso, Infrastructure Plat (Plat Book 47, Page 5).
- 4. WVID will record this instrument in the public records of Sarasota County, Florida, at its expense.

NOW, THEREFORE, the City of North Port, Florida, hereby consents to West Villages Improvement District's acquisition of the Property.

Approved by the City Commission of the City o	f North Port, Florida on, 20			
	CITY OF NORTH PORT, FLORIDA			
	BARBARA LANGDON MAYOR			
ATTEST				
HEATHER FAUST, MMC				
APPROVED AS TO FORM AND CORRECTNESS				
AMBER L. SLAYTON, B.C.S. CITY ATTORNEY				

SKETCH OF DESCRIPTION

SHEET_1_OF _2__

COACH HOMES AT GRAN PARADISO WATER MANAGEMENT TRACT (LAKE #61)

DESCRIPTION:

A part of Tract 312, Gran Paradiso, Infrastructure, recorded in Plat Book 47, Page 5, Public Records of Sarasota County, Florida, described as follows:

Commence at the intersection of the North Right of Way Line of U.S. Highway No. 41 (State Road No. 45) and the West Line of Section 29, Township 39 South, Range 20 East; thence S.89°38'31"E., along said North Right of Way line of U.S. Highway No. 41, a distance of 641.10 feet; thence N.00°21'29"E., perpendicular to said North Right of Way line of U.S. Highway No. 41, a distance of 110.00 feet, for the POÍNT OF BEGINNING; thence along the Southwest Boundary line of Coach Homes II at Gran Paradiso, per declaration of Condominium recorded in Official Records Instrument No. 2016129832, of the Public Records of Sarasota County, Florida, the following three (3) courses: (1) N.00°21'29"E., a distance of 53.51 feet to a point on a non-tangent curve to the right, having: a radius of 541.50 feet, a central angle of 48°18'41", a chord bearing of N.39°16'38"W., and a chord length of 443.18 feet; (2) thence along the arc of said curve, an arc length of 456.59 feet; (3) thence N.66*14'43"W., a distance of 66.19 feet, to a point on the northeasterly Line of Tract 312, Gran Paradiso, Infrastructure, recorded in Plat Book 47, Page 5 of the Public Records of Sarasota County, Florida; thence along said northeasterly line of Tract 312, the following two (2) courses: (1) S.23°45'17"W., a distance of 26.35 feet to a point on a non-tangent curve to the right, having: a radius of 674.36 feet, a central angle of 16°06'22", a chord bearing of S.31°52'15"W., and a chord length of 188.94 feet; (2) thence along the arc of said curve, an arc length of 189.57 feet, to a point of cusp of a non-tangent curve to the right, having: a radius of 25.00 feet, a central angle of 137°47'03", a chord bearing of S.71°10'11"E., and a chord length of 46.65 feet; thence leaving said Boundary Line of Tract 312, along the arc of said curve, an arc length of 60.12 feet, to a point on a reverse curve to the left, having: a radius of 95.00 feet, a central angle of 46°14'48", a chord bearing of S.25°24'04"E., and a chord lenath of 74.62 feet; thence along the arc of said curve, an arc length of 76.68 feet returning to said Boundary Line of Tract 312 same being a point on a reverse curve to the right, having: a radius of 100.00 feet, a central angle of 36°47'10", a chord bearing of S.30°07'53"E., and a chord length of 63.11 feet; thence along said Boundary Line of Tract 312, the following four (4) courses: (1) along the arc of said curve, an arc length of 64.20 feet, to a point on a reverse curve to the left, having: a radius of 115.00 feet, a central angle of 73°03'05", a chord bearing of S.48*15'50"E., and a chord length of 136.89 feet; (2) thence along the arc of said curve, an arc length of 146.62 feet; (3) thence S.87*15'02"E., a distance of 215.24 feet; (4) thence S.89*38'31"E. a distance of 26.21 feet to the POINT OF BEGINNING.

Containing 83,656 Square Feet, 1.9205 acres more or less.

Randall E. Britt, Professional Land Surveyor Florida Certification Number 3979

NOTE: NOT VALID UNLESS IMPRINTED WITH EMBOSSED LAND SURVEYOR'S SEAL. OR VALIDATED SURVEYOR'S DIGITAL SIGNATURE ON PORTABLE DOCUMENT FILE

NOT A BOUNDARY SURVEY:

PREPARED FOR: **Lennar Homes**



BRITT SURVEYING, INC.

LAND SURVEYORS AND MAPPERS CERTIFICATE OF AUTHORIZATION NO. L.B. 6638

680 U.S. 41 Bypass North, Suite 1, Venice Florida 34285 Telephone: (941) 493-1396 Fax: (941) 484-5766

Email: BSI@Brittsurveying.com

DATE: <u>04/12/2023</u>

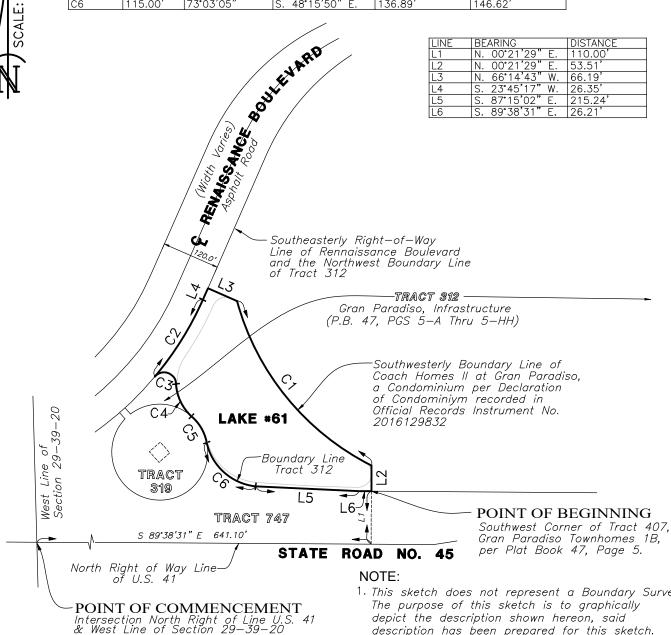
JOB NUMBER: <u>22-11-15</u>

SKETCH OF DESCRIPTION

SHEET_2_ OF _2_

COACH HOMES AT GRAN PARADISO WATER MANAGEMENT TRACT (LAKE #61)

CURVE	RADIUS	DELTA ANGLE	CHORD BEARING	CHORD LENGTH	ARC LENGTH
C1	541.50'	48°18'41"	N. 39°16'38" W.	443.18'	456.59'
C2	674.36'			188.94'	189.57
C3	25.00'	137°47'03"	S. 71°10'11" E.	46.65'	60.12'
C4 C5	95.00'	46*14'48"	S. 25°24'04" E.	74.62'	76.68'
C5	100.00'		S. 30°07'53" E.	63.11'	64.20'
C6	115.00'	73'03'05"	S. 48°15'50" E.	136.89'	146.62'



- 1. This sketch does not represent a Boundary Survey. description has been prepared for this sketch.
- 2. The bearings shown hereon refer to an assumed meridian. Plat bearing for the South Line of Section $29-39-20 = S.89^{\circ}41'04''E$.

PREPARED FOR: **Lennar Homes**

200,

BRITT SURVEYING, INC.

LAND SURVEYORS AND MAPPERS CERTIFICATE OF AUTHORIZATION NO. L.B. 6638

680 U.S. 41 Bypass North, Suite 1, Venice Florida 34285 Telephone: (941) 493-1396 Fax: (941) 484-5766 Email: bsi@brittsurveying.com

DATE: <u>11/16/2022</u> JOB NUMBER: <u>22-11-15</u>

SKETCH OF DESCRIPTION

SHEET_1_OF_3_

COACH HOMES AT GRAN PARADISO WATER MANAGEMENT TRACT (LAKE #63)

DESCRIPTION:

A part of Tract 312, Gran Paradiso, Infrastructure, recorded in Plat Book 47, Page 5, Public Records of Sarasota County, Florida, described as follows:

Commence at the Southwest corner of Section 29, Township 39 South, Range 20 East, City of North Port, Sarasota County, Florida; thence 5 89'41'04" E, along the South line of said Section 29, Township 39 South, Range 20 East, a distance of 866.32 feet; thence N 00'18'56" E, perpendicular to the South line of Section 29, Township 39 South, Range 20 East, a distance of 453.86 feet to the POINT OF BEGINNING, same being a point on a non-tangent curve to the right having: a radius of 267.00 feet; a central angle of 126'09'10"; a chord bearing of N 23'55'28" W; and a chord length of 476.12 feet; thence along the arc of said curve an arc length of 587.88 feet, to a point on a compound curve to the right having: a radius of 80.00 feet; a central angle of 105'24'13", a chord bearing of S 88'06'47" E; and a chord length of 127.28 feet; thence along the arc of said curve an arc length of 147.17 feet, to a point on a compound curve to the right having: a radius of 487.51 feet; a central angle of 07'33'05"; a chord bearing of 5 31'38'07" E; and a chord length of 64.21 feet; thence along the arc of said curve an arc length of 64.25 feet, to a point on a reverse curve to the left having: a radius of 832.00 feet; a central angle of 08'13'24"; a chord bearing of S 31'58'17" E; and a chord length of 119.31 feet; thence along the arc of said curve an arc length of 119.41 feet, to a point on a reverse curve to the right having: a radius of 500.00 feet; a central angle of 26'07'24"; a chord bearing of S 33'01'17" E; and a chord length of 226.00 feet; thence along the arc of said curve an arc length of 227.97 feet, to a point on a compound curve to the right having: a radius of 50.00 feet; a central angle of 57.43 feet, to the POINT OF BEGINNING.

Containing 116,361 Square Feet 2.6713 Acres more or less.



Digitally signed by RANDALL E BRITT Date: 2022.11.30 13:24:57 -05'00'

NOT A BOUNDARY SURVEY:

Randall E. Britt, Professional Land Surveyor
Florida Certification Number 3979
Note: Not Valid Univers Imprinted With Embosaed Land Surveyor's Seel

PREPARED FOR: Lennar Homes


BRITT

DKI

BRITT SURVEYING, INC.

LAND SURVEYORS AND MAPPERS
CERTIFICATE OF AUTHORIZATION NO. L.B. 6638
680 U.S. 41 Bypass North, Suite 1, Venice Florida 34285
Telephone: (941) 493-1396
Email: Ssi@britsurveying.com

DATE: 11/10/2022 JOB NUMBER: 22-11-15B



SKETCH OF DESCRIPTION

SHEET_3__ OF _3__

COACH HOMES AT GRAN PARADISO WATER MANAGEMENT TRACT (LAKE #63)

ı	LINE	BEARING	DISTANCE
I	L1	N 86"58'02" W	57.43

CURVE	RADIUS	DELTA ANGLE	CHORD BEARING	CHORD LENGTH	ARC LENGTH
C1	267.00'	126'09'10"	N 23"53'28" W	476.12'	587.88'
C2	80.00"	105'24'13"	S 88'06'47" E	127.28'	147.17'
C3	487.51'	7'33'05"	S 31"38"07" E	64.21'	64.25'
C4	832.00'	873'24"	S 31'58'17" E	119.31	119.41
C5	500.00'	26'07'24"	S 23'01'17" E	226.00'	227.97'
C6	60.00"	102'59'33"	S 41'32'11" W	93.91"	107.85

PREPARED FOR: Lennar Homes

DATE: 11/10/2022 JOB NUMBER: 22-11-15B



BRITT SURVEYING, INC.

LAND SURVEYORS AND MAPPERS
CERTIFICATE OF AUTHORIZATION NO. L.B. 6638
680 U.S. 41 Bypass North, Suite 1, Venice Florida 34285
Telephone: (941) 493-1396
Email: bei@brifsurveying.com

SKETCH OF DESCRIPTION

SHEET_ 18 OF _ 2

COACH HOMES AT GRAN PARADISO WATER MANAGEMENT TRACT (LAKE #69)

DESCRIPTION:

A part of Tract 312, Gran Paradiso, Infrastructure, as recorded in Plat Book 47, Page 5, Public Records of Sarasota County, Florida, described as follows:

COMMENCE at the Southeast carner of TRACT 747, GRAN PARADISO INFRASTRUCTURE, as recorded in Plat Book 47, Page 5, of the Public Records of Sarasota County, Florida; thence N.13*10*59*E., a distance of 85.47 feet to the Southeast corner of TRACT 312, of said GRAN PARADISO INFRASTRUCTURE; thence along the southeasterly line of said TRACT 312 the following four (4) courses: (1) N.28*34*57*E., a distance of 815.30 feet; (2) thence N.32*40*52*E., a distance of 218.86 feet; (3) thence N.44*11*28*E., a distance of 636.94 feet; (4) thence N.43*11*09*E., a distance of 167.29 feet, thence N.46*48*51*W., perpendicular to said southeasterly line of TRACT 312, a distance of 401.11 feet to the POINT OF BEGINNING; thence S.44*04*38*W., a distance of 167.30 feet to a point on a curve to the right having a radius of 334.00 feet, a central angle of 122*57*52*, a chord bearing of N.74*26*25*W., and a chord length af 586.95 feet; thence along the arc of said curve an arc length of 716.81 feet to a point on a compound curve to the right having a radius of 88.00 feet, a central angle of 70*06*40*, a chord bearing of N.22*05*51*E., and a chord length of 101.09 feet; thence along the arc of said curve an arc length of 107.68 feet to a point on a compound curve to the right having a radius of 983.11 feet, a central angle of 42*49*00*, a chord bearing of N.78*33*42*E., and a chord length of 717.70 feet; thence along the arc of said curve an arc length of 734.67 feet; to a point on a campound curve to the right having a radius of 93.00 feet, a central angle of 123*22*12*, a chord bearing of S.18*20*42*E., and a chord length of 76.5*2*, and a chord length of 65.75* feet; thence along the arc of said curve an arc length of 93.00 feet, a central angle of 123*22*12*, a chord bearing of S.18*20*42*E., and a chord length of 65.00 feet to the POINT OF 85*01*10*10*01*

Parcel contains 291713 square feet, or 6.6968 acres more or less.

Being in Section 29, Township 39 South, Range 20 East, Sarasota County, Florida.



Digitally signed by RANDALL E BRITT Date: 2022.11.30 13:30:23 -05'00'

NOT A BOUNDARY SURVEY:

Randall E. Britt, Professional Land Surveyor Florida Certification Number 3979 Note: Not Valid Unless Imprinted With Embassed Land Surveyor's Sea

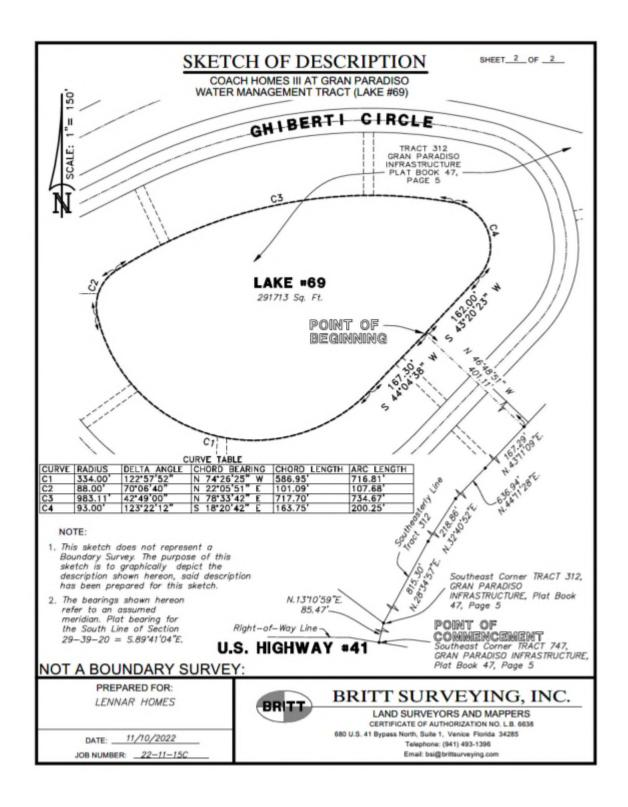
PREPARED FOR: LENNAR HOMES

BRITT

BRITT SURVEYING, INC.

LAND SURVEYORS AND MAPPERS
CERTIFICATE OF AUTHORIZATION NO. L.B. 6638
680 U.S. 41 Bypass North, Suite 1, Venice Florida 34285
Telephone: (941) 493-1396
Email: bal@britsurveying.com

DATE: 11/10/2022 JOB NUMBER: 22-11-15C



SKETCH OF DESCRIPTION

SHEET_1_OF_2_

COACH HOMES AT GRAN PARADISO WATER MANAGEMENT TRACT (LAKE #70)

DESCRIPTION:

A part of Tract 312, Gran Paradiso, Infrastructure, recorded in Plat Book 47, Page 5, Public Records of Sarasota County, Florida, described as follows:

Commence at the Southwest corner of Section 29, Township 39 South, Range 20 East, City of North Port, Sarasata County, Florida; thence 5.89'41'04"E., along the South line of said Section 29, Township 39 South, Range 20 East, a distance of 2582.62 feet; thence N.00'18'56"E., perpendicular to the South line of Section 29, Township 39 South, Range 20 East, a distance of 946.69 feet; thence along the southeasterly line of Tract 312 per said Plot the following four (4) courses: (1) N.32'41'20"E., a distance of 136.94 feet; (2) thence N.44'11'28"E., a distance of 636.94 feet; (3) thence N.43'11'09"E., a distance of 379.89 feet; (4) thence N.45'53'57"E., a distance of 197.82 feet; thence N.46'06'03'W., perpendicular to said southeasterly line of Tract 312, a distance of 99.88 feet to the POINT OF BEGINNING, thence N.43'53'57"E. a distance of 338.97 feet; to a point on a curve to the left having: a radius of 40.00 feet, a central angle of 147'00'41", a chord bearing of N.29'36'24"W., a chord length of 76.71 feet; thence along the arc of said curve, an arc length of 102.63 feet to a point on a reverse curve to the right having: a radius of 237.00 feet, a central angle of 18'13'55", a chord bearing of S.86'00'13"W., a chord length of 75.10 feet; thence along the arc of said curve, an arc length of 75.42 feet; thence N.84'52'49"W. a distance of 12.61 feet to a point on a non-tangent curve to the right having: a radius of 720.00 feet, a central angle of 14'21'22", a chord bearing of S.89'27'34"W., a chord length of 180.40 feet; thence along the arc of said curve and along the southerly Right—of—Way line of Renaissance Baulevard as described in Plat Book 47, Page 5, Public Records of Sarasata County, Florida, an arc length of 180.40 feet; thence S.06'18'04"E. a distance of 212.64 feet to a point on a curve to the right having: a radius of 197.05 feet, a central angle of 14'21'22", a chord bearing of S.03'23'07"W., a chord length of 66.31 feet; thence along the arc of said curve, an arc length of 66.63 feet to a point on a r

Containing 603,03 Square Feet, 1.3844 Acres more or less.

Being in Section 29, Township 39 South, Range 20 East, Sarasota County, Florida.



Digitally signed by RANDALL E BRITT Date: 2022.11.30 13:26:45 -05'00'

NOT A BOUNDARY SURVEY:

Randall E. Britt, Professional Land Surveyor Florida Certification Number 3979

PREPARED FOR: Lennar Homes

BRITT

BRITT SURVEYING, INC.

LAND SURVEYORS AND MAPPERS CERTIFICATE OF AUTHORIZATION NO. L.B. 6638 680 U.S. 41 Bypass North, Suite 1, Venice Florida 34285 Telephone: (941) 493-1396 Fax: (941) 484-5766 Email: bsigbrifsurveying.com

DATE: 11/16/2022 JOB NUMBER: 22-11-15

